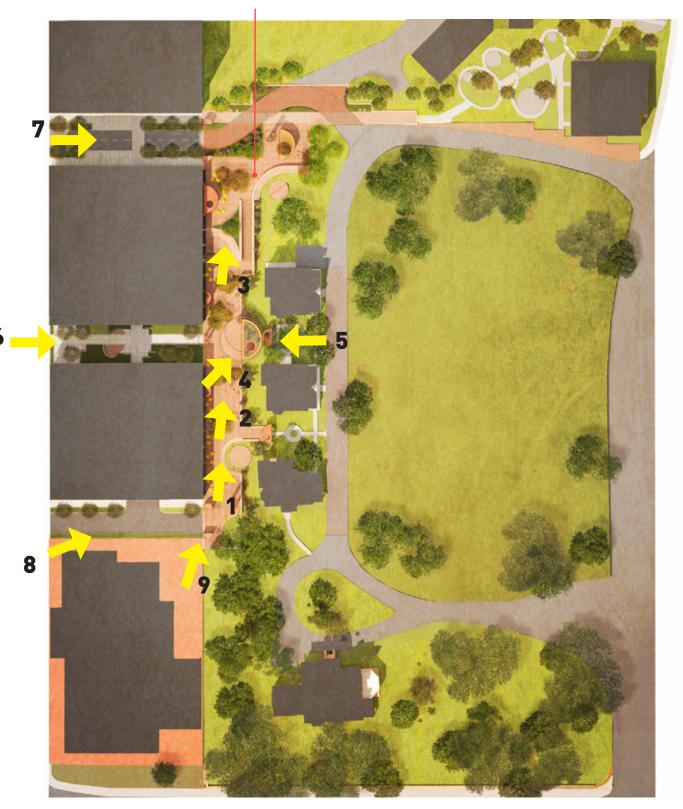
A plan diagram indicating a number of key visuals - as shown on the following pages - to help illustrate the public routes into Creativity Way from 6th Street.

Note: The Conservatory is a concept that is currently under review by GU and will be the subject of a future Campus Plan application.



ZONING COMMISSION District of Columbia CASE NO.12-15C EXHIBIT NO.21A4

A series of visuals illustrating the public benefits that Creativity Way has to offer to 6th Street and the wider neighbourhood.



1. View from the southern end of Creativity Way looking north



2. View of Creativity Way looking north

A series of visuals illustrating the public benefits that Creativity Way has to offer to 6th Street and the wider neighbourhood.



3. View of Creativity Way looking north towards Tapscott Street entrance




4. Detailed view of Creativity Way Pavilion and Gateway through to Olmsted Green

A series of visuals illustrating the public benefits that Creativity Way has to offer to 6th Street and the wider neighbourhood.



5. View between Fay and Denison Houses, looking west through Creativity Way Gateway/Pavilion to Creativity Way and 6th Street beyond.

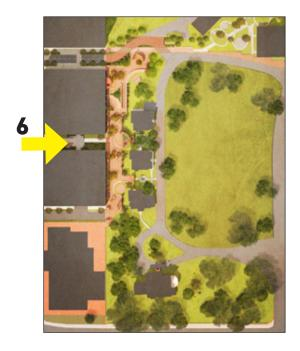


Note: Final position and detail of security lines is subject to design development

A series of visuals illustrating the public benefits that Creativity Way has to offer to 6th Street and the wider neighbourhood.




6. A view looking towards a Creativity Way entrance Portal and the Pavilion from the 'Green Finger' route



A series of visuals illustrating the public benefits that Creativity Way has to offer to 6th Street and the wider neighbourhood.



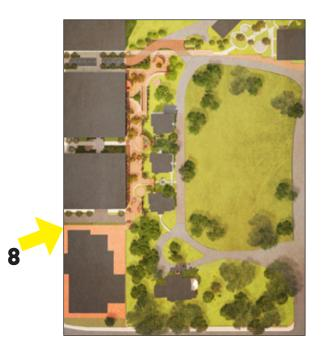


7. Day-time and night-time views looking towards the northern end of Creativity Way and the entrance into the Campus from Tapscott St

A series of visuals illustrating the public benefits that Creativity Way has to offer to 6th Street and the wider neighbourhood.



8. A view of the Creativity Way's entrance portal and Ballard House from the southern edge of Morse St



A series of visuals illustrating the public benefits that Creativity Way has to offer to 6th Street and the wider neighbourhood.



9. An aerial view looking north along Creativity Way, from the northern edge of Parcel 1

